





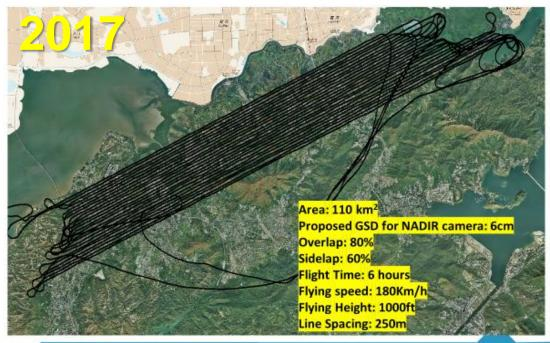


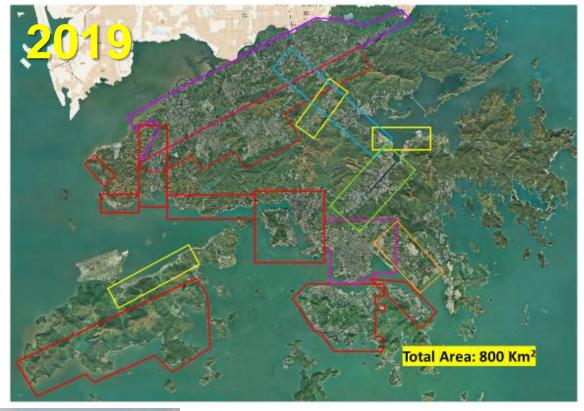




Project Experience of Data Acquisition

At 6th Sep 2017 – We Made This Record
Single Day Captured 110km² AOI Oblique + Nadir Aerial Data







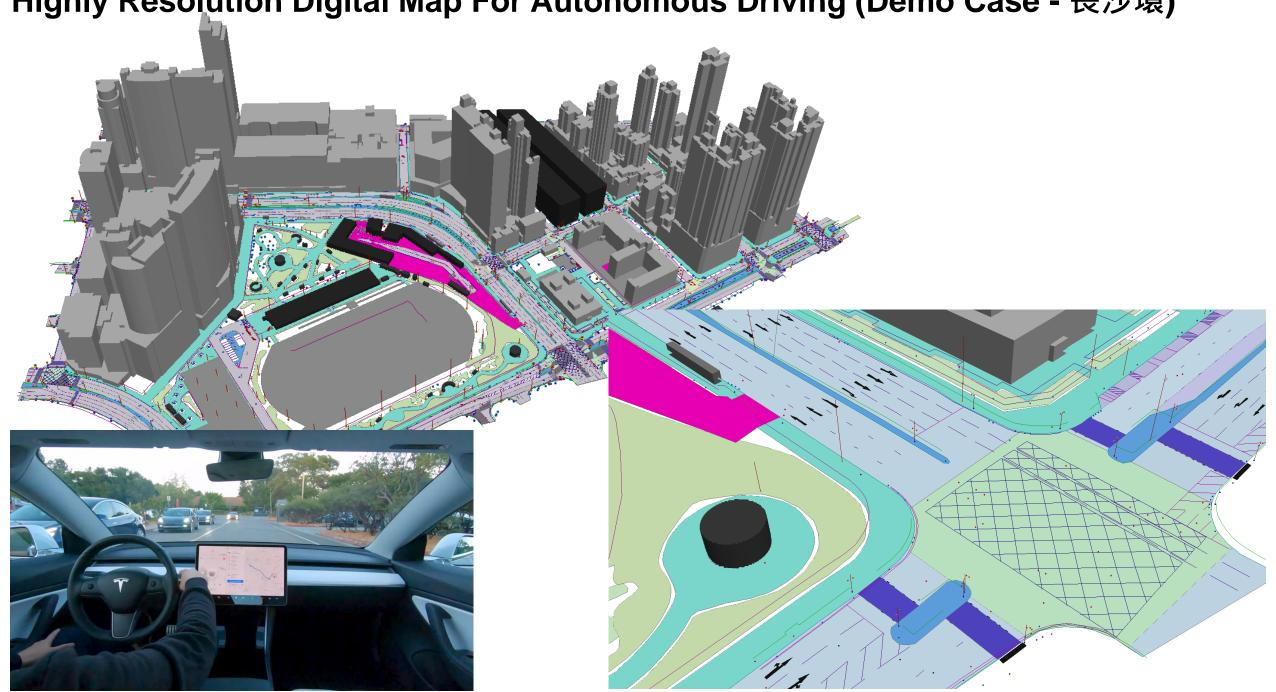
2 Months Finished
1,106 km² Generated
100TB Data

3D Digital City Model Created by Our Patented System at 2017 in Ground Resolution of 5cm






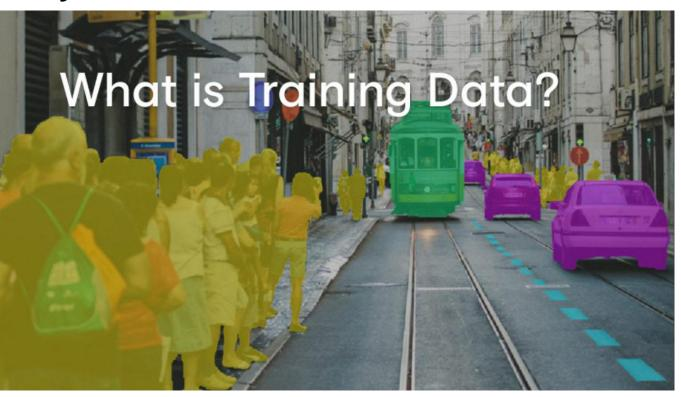
Highly Resolution Digital Map For Autonomous Driving (Demo Case - 長沙環)



Backpack Mobile Mapping System in Statue Square (Demo Case - 皇后像廣場)




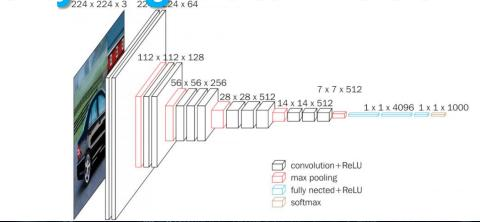
Key To Success --- for Smart Government ---- City Big Data + GeoAl





2D Imagery Data









Facilitate Decision Making in Emergency Response & Optimise Routine Operation



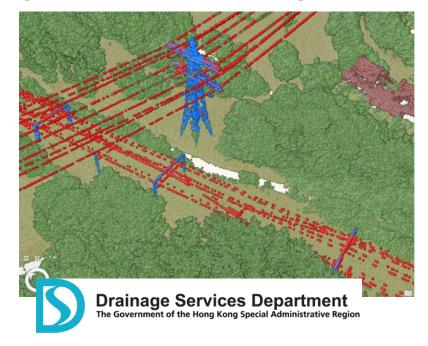


Environmental Protection Department






DEPARTMENT





Custom Al Auto Analysis Applicationsetc... Streetview Objects Detection















Smart City Group



Q&A

